



Opens route in mobile browser or app

Ciclovia del Ticino (the Ticino cycleway)

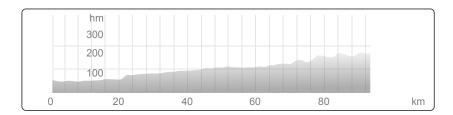
by ItalyCyclingGuide

This route provides a link between Pavia on the Po and Sesto Calende on the Lago di Maggiore. The northern section also forms part of the Naviglio Grande which connects to central Milano. The route is mainly on surfaced cycleway with a short section on quiet roads at the Pavia end. For more information go to italy-cycling-guide.info

DISTANCE: 93 km

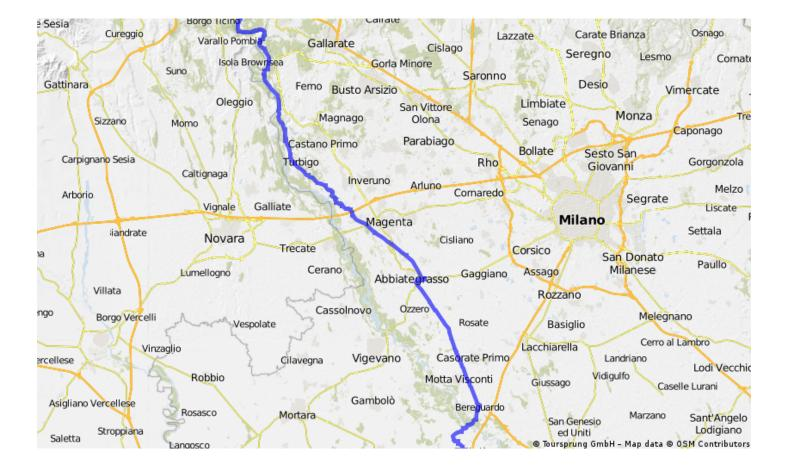
TOTAL VERTICAL CLIMB: 220 hm

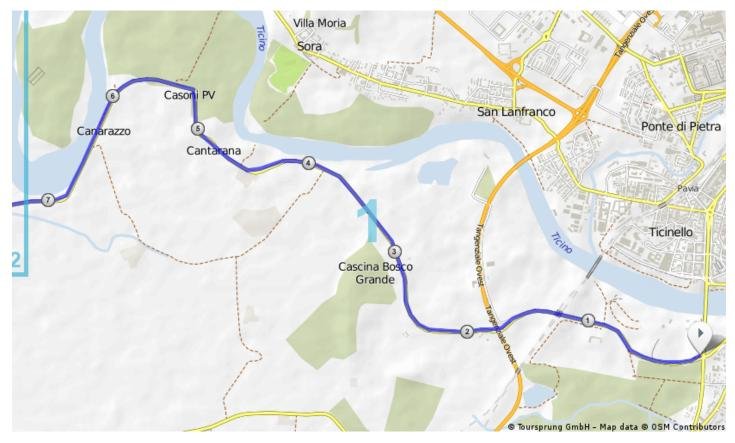
SURFACE: Paved











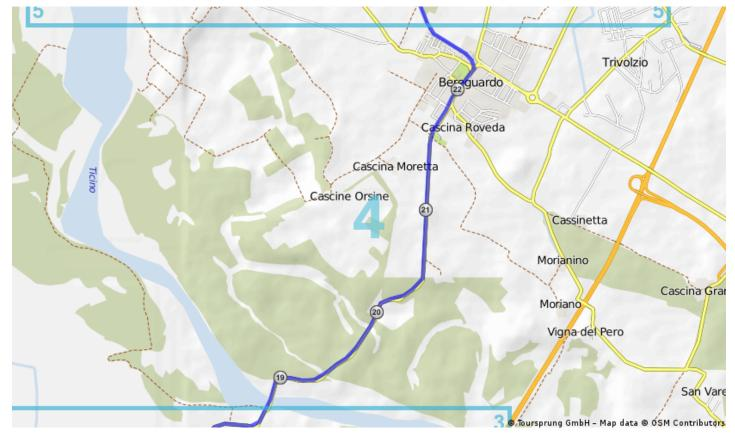
Map 1 / 21



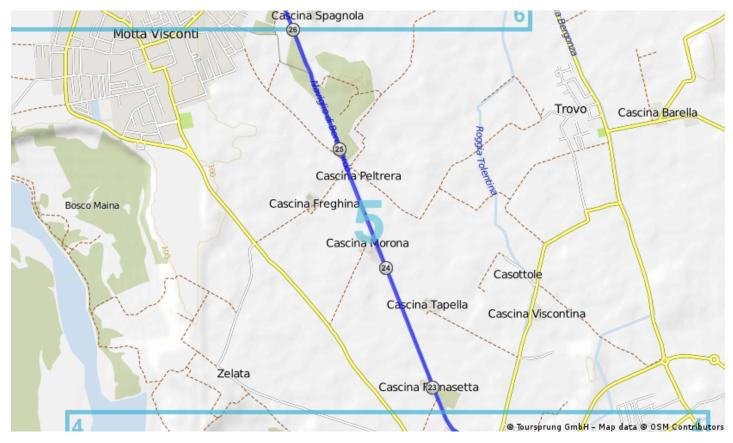
Map 2 / 21



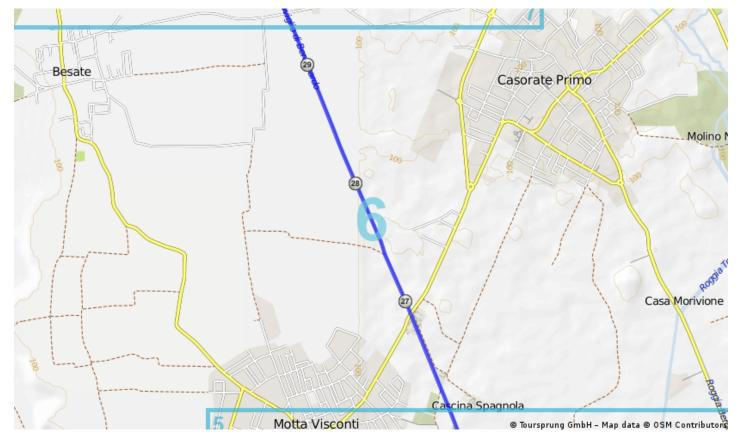
Map 3 / 21



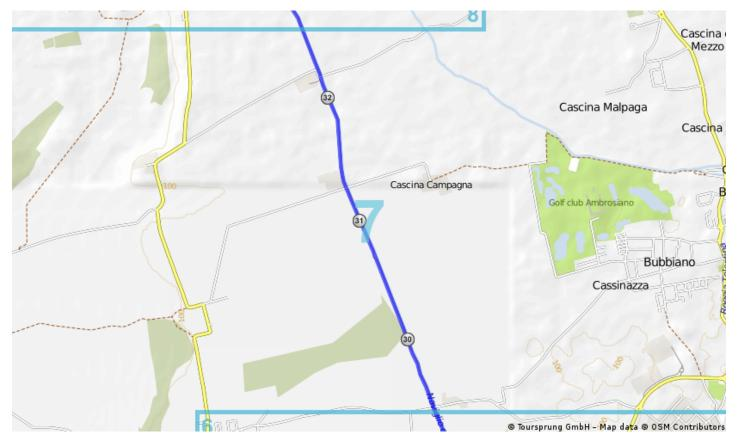
Map 4 / 21



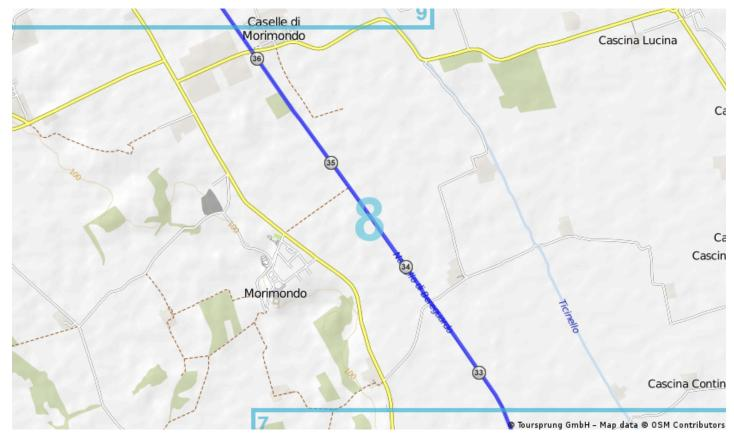
Map 5 / 21



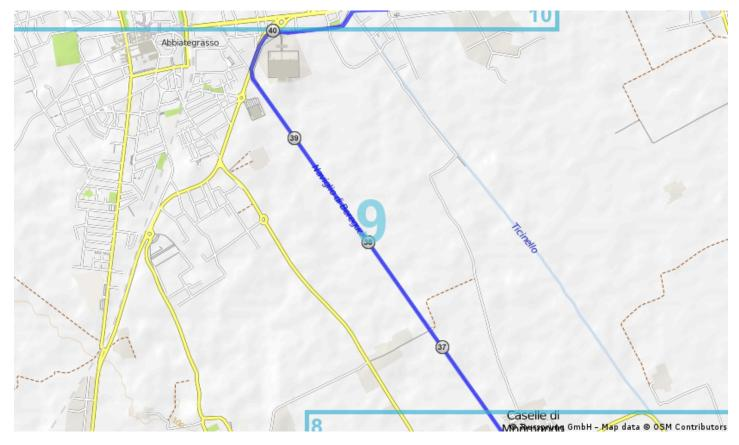
Map 6 / 21



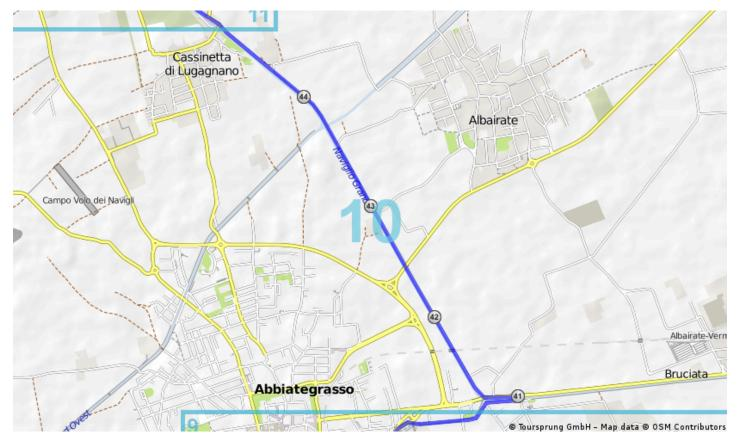
Map 7 / 21



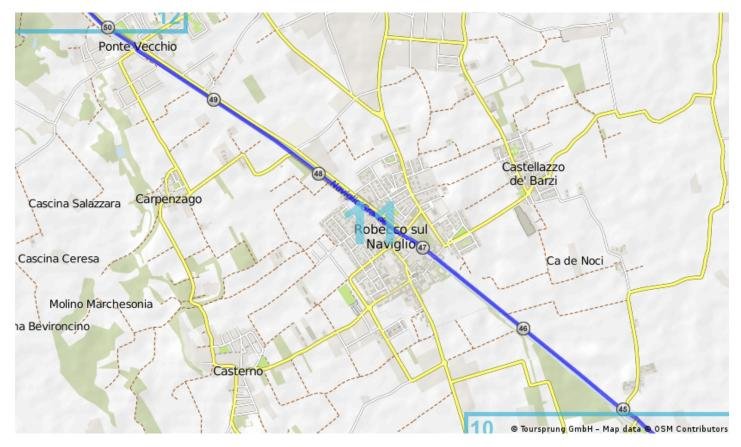
Map 8 / 21



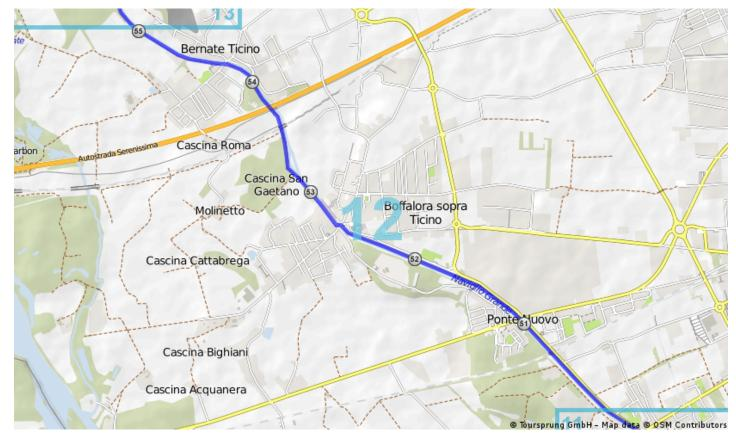
Map 9 / 21



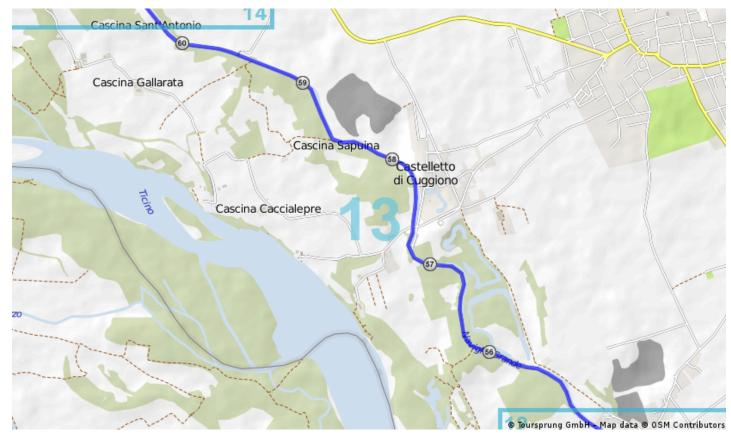
Map 10 / 21



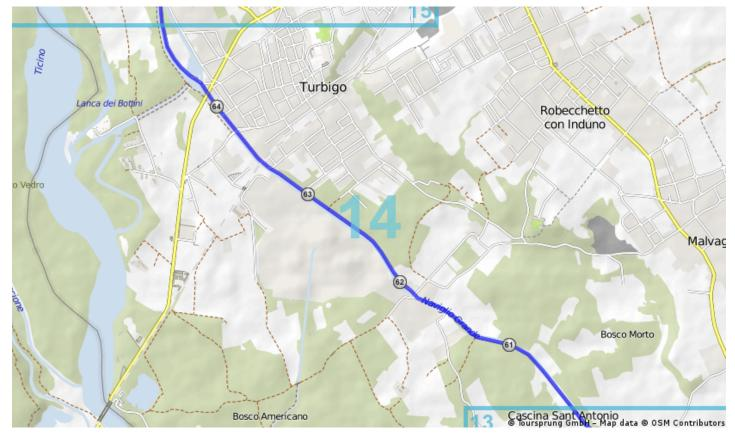
Map 11 / 21



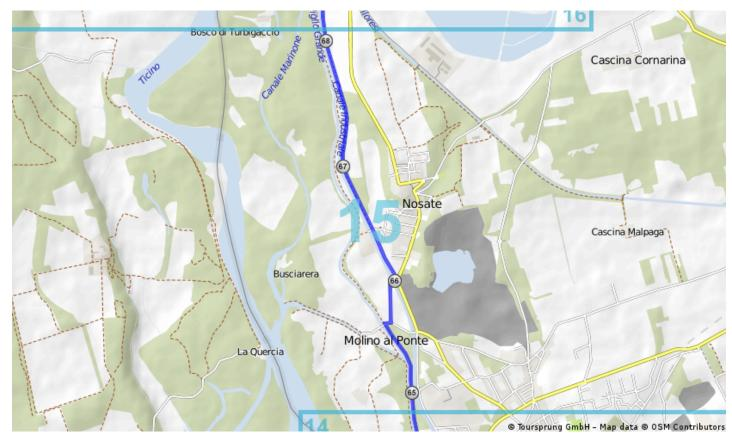
Map 12 / 21



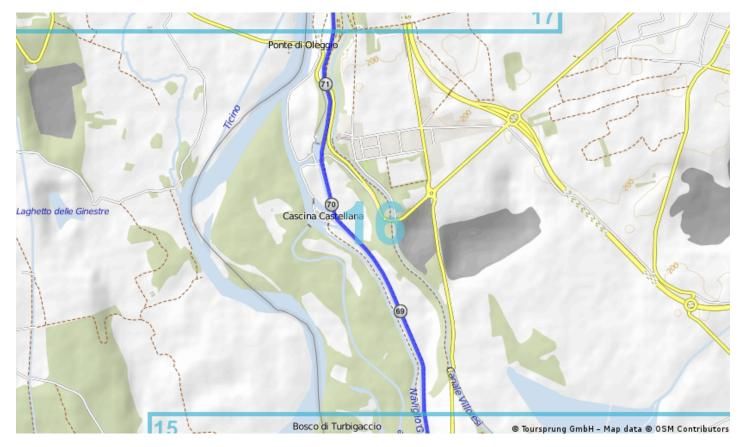
Map 13 / 21



Map 14 / 21



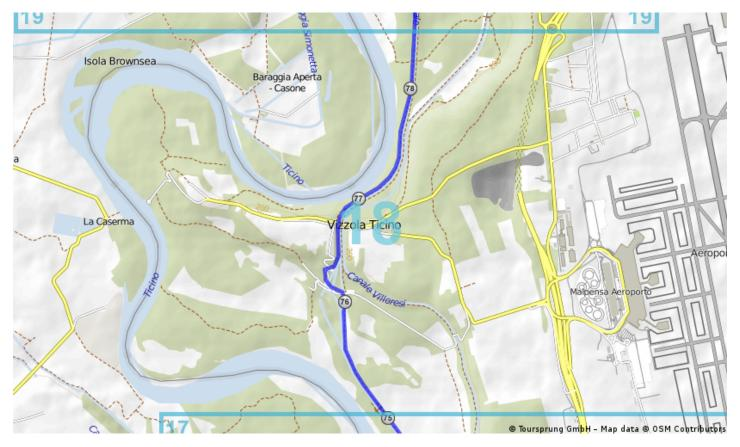
Map 15 / 21



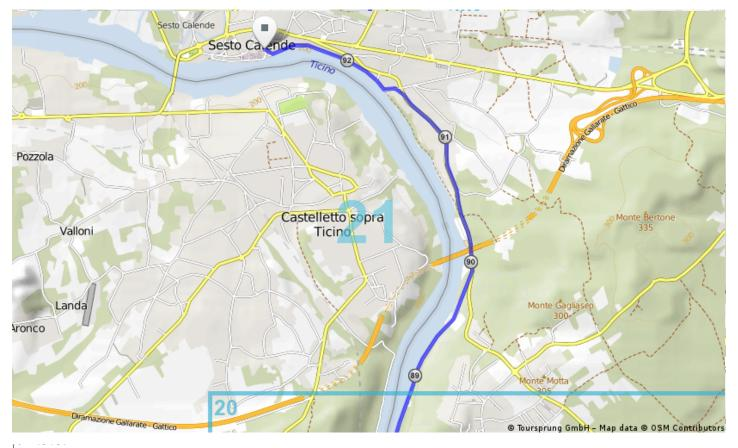
Map 16 / 21



Map 17 / 21



Map 18 / 21



powered by Bikemap • http://www.bikemap.net/en/route/2721741/ • 07/28/2014