



Opens route in mobile browser or app

## Genova centre

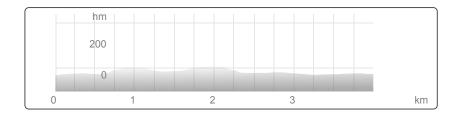
by ItalyCyclingGuide

A route through the centre of Genova that takes in the Via Garibaldi with the UNESCO World Heritage listed *Palazzi de Rolli*. This forms part of a cycle touring route along the coast of Liguria - for more information visit <u>italy-cycling-guide.info</u>.

**DISTANCE**: 4 km

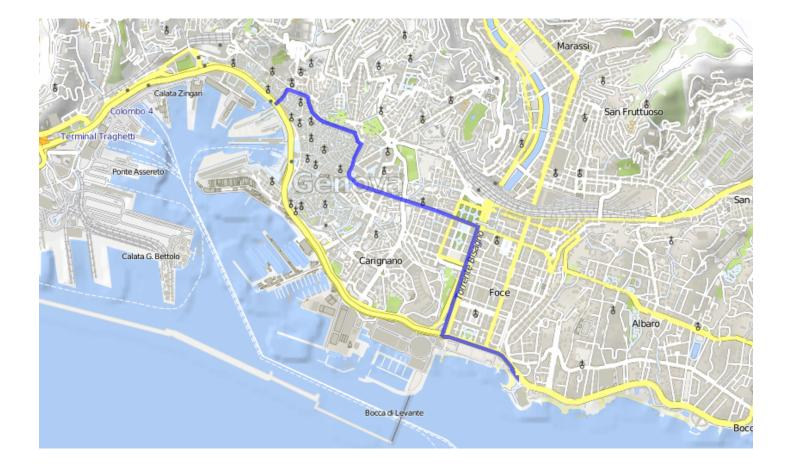
TOTAL VERTICAL CLIMB: 50 hm

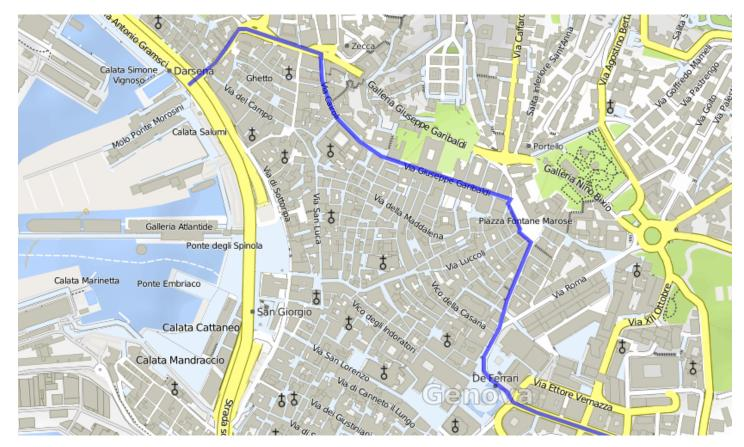
SURFACE: Paved



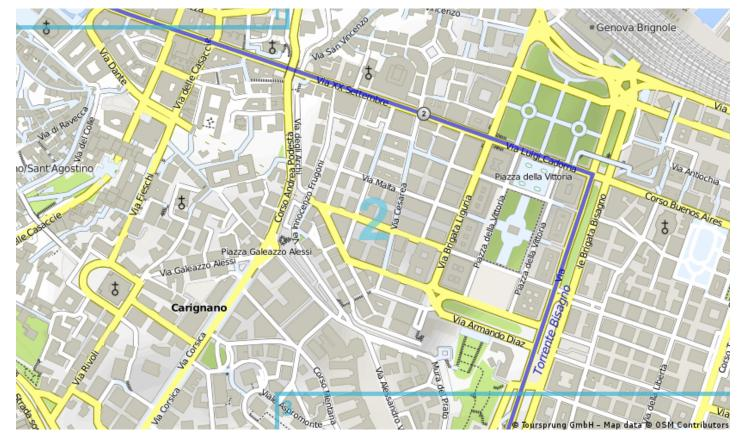








Map 1/3



Map 2 / 3



Map 3 / 3





Opens route in mobile browser or app

## Genova - Nervi variant

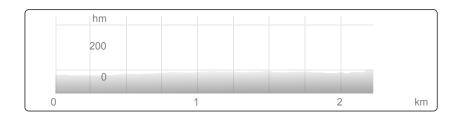
by ItalyCyclingGuide

A route out of Genova through the Nervi district. This forms part of a cycle touring route along the coast of Liguria - for more information visit <u>italy-cycling-guide.info</u>. Note: the road used by this section of the route is one-way, so the route only works if you are heading south.

DISTANCE: 2 km

TOTAL VERTICAL CLIMB: 30 hm

SURFACE: Paved











Map 1 / 2



Map 2 / 2

powered by Bikemap • http://www.bikemap.net/en/route/2786417/ • 09/05/2014