



Opens route in mobile browser or app

Ciclopista del Sole (eurovelo 7) - Part 6

by ItalyCyclingGuide

The Emilia-Romagna section of the Ciclopista del Sole (eurovelo 7) cycleway.

Note this variant goes via Bologna - there's another variant via Modena. For more information go to italy-cycling-guide.info

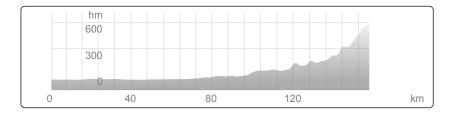
DISTANCE: 157 km

TOTAL VERTICAL CLIMB: 1120 hm

SURFACE:

Unpaved

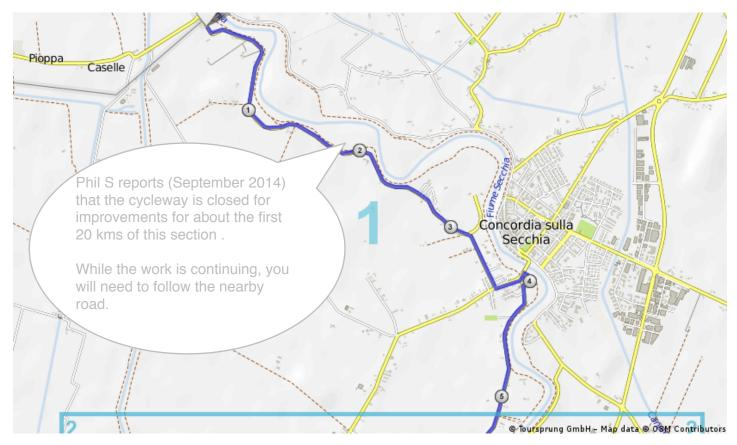
Paved













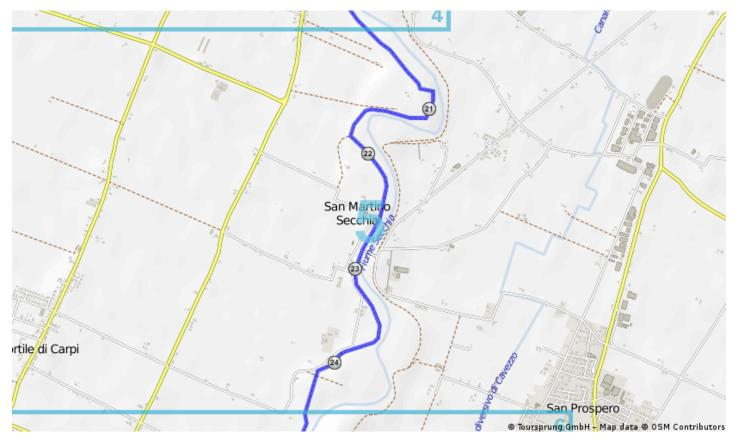
Map 2 / 30



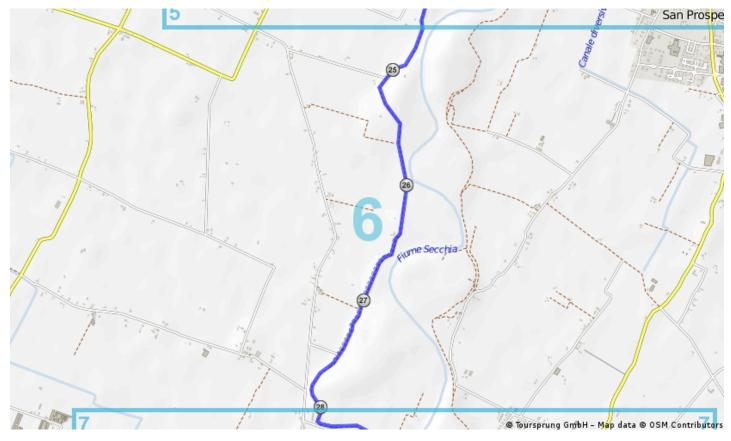
Map 3 / 30



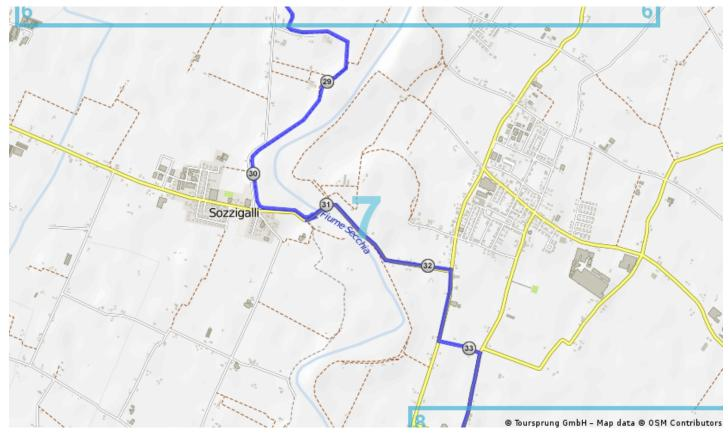
Map 4 / 30



Map 5 / 30



Map 6 / 30



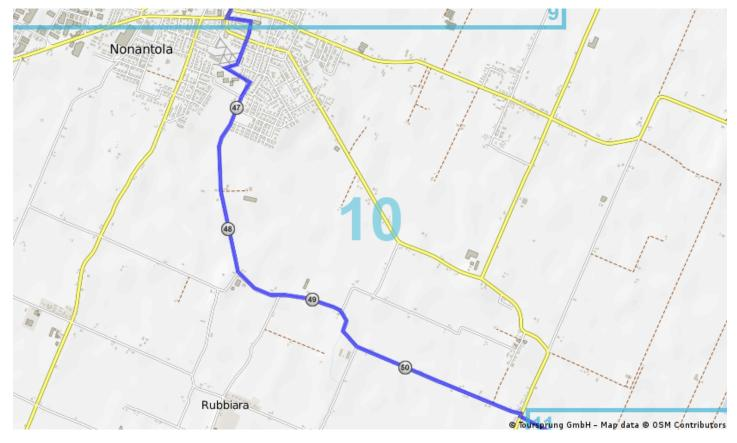
Map 7 / 30



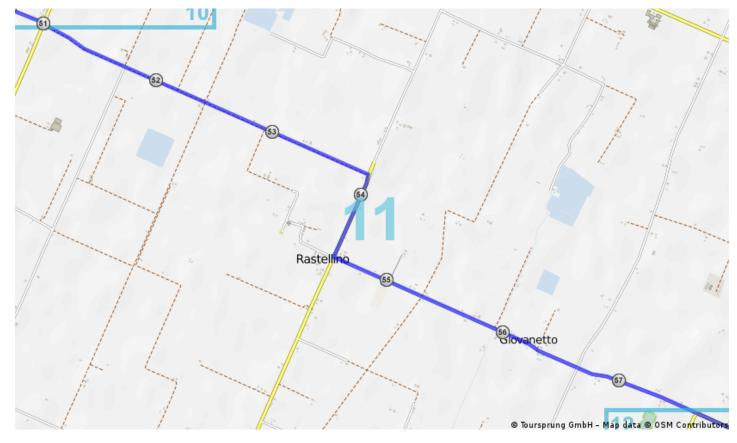
Map 8 / 30



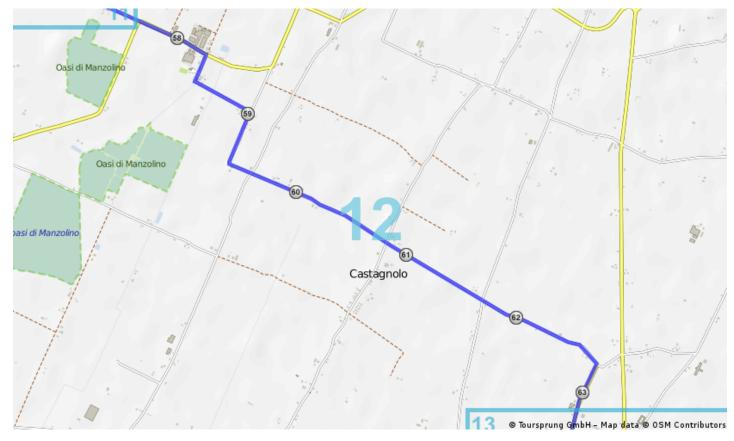
Map 9 / 30



Map 10 / 30



Map 11 / 30



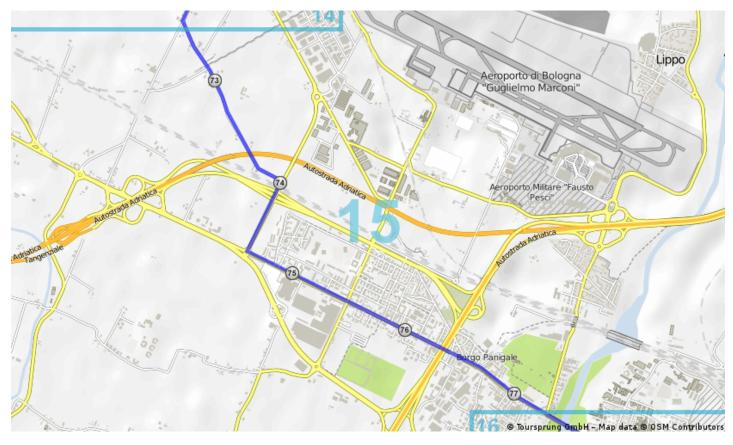
Map 12 / 30



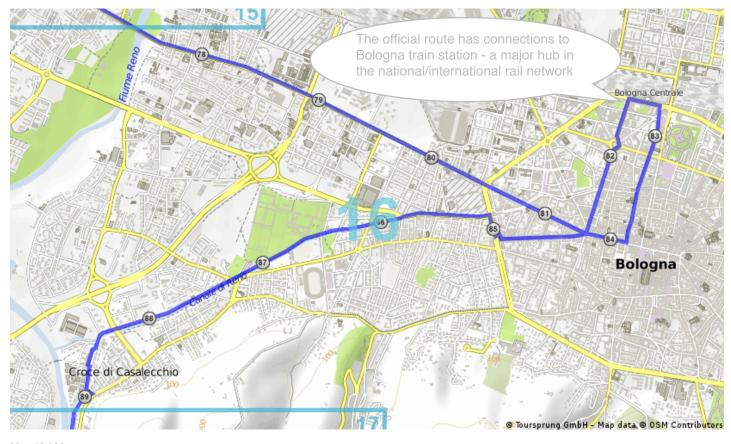
Map 13 / 30



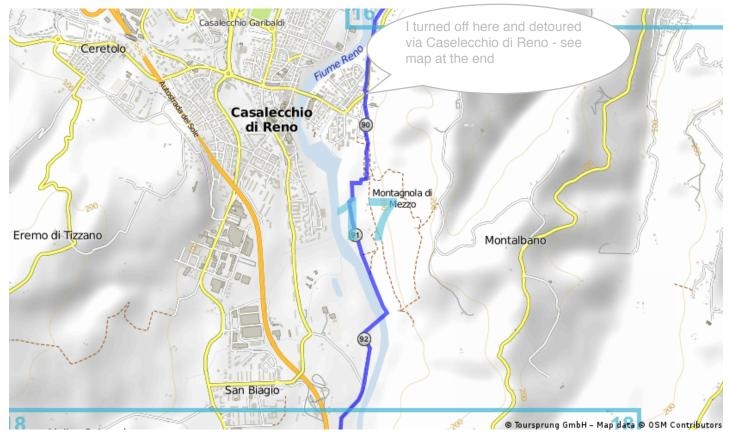
Map 14 / 30



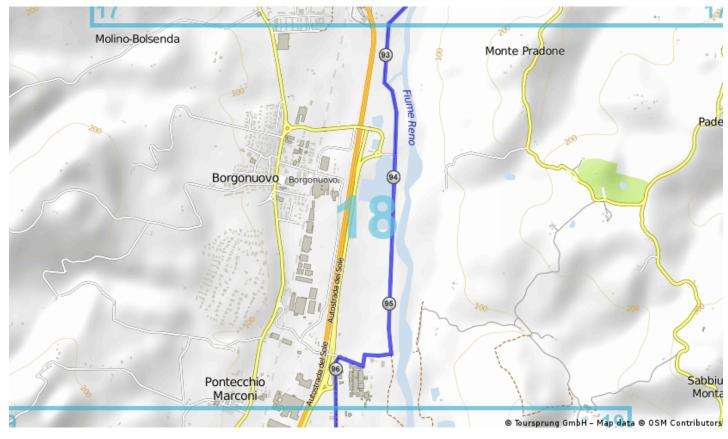
Map 15 / 30



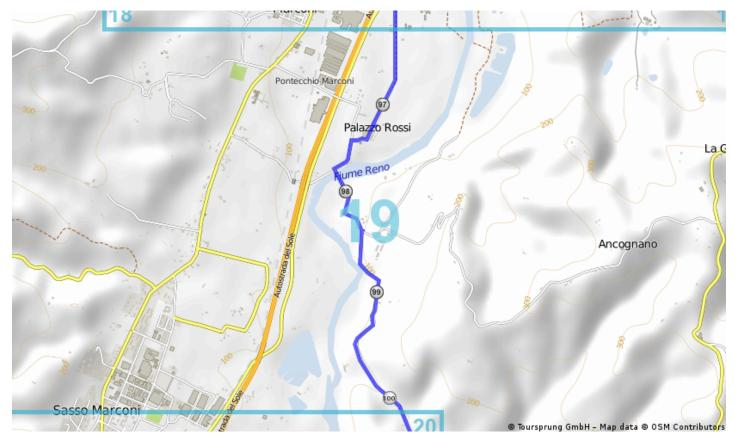
Map 16 / 30



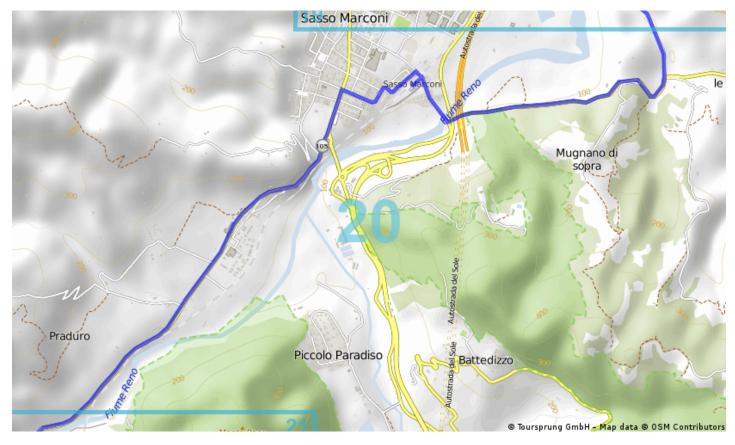
Map 17 / 30



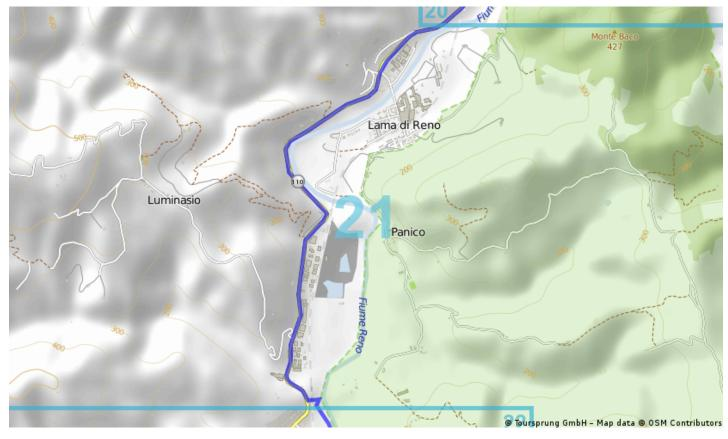
Map 18 / 30



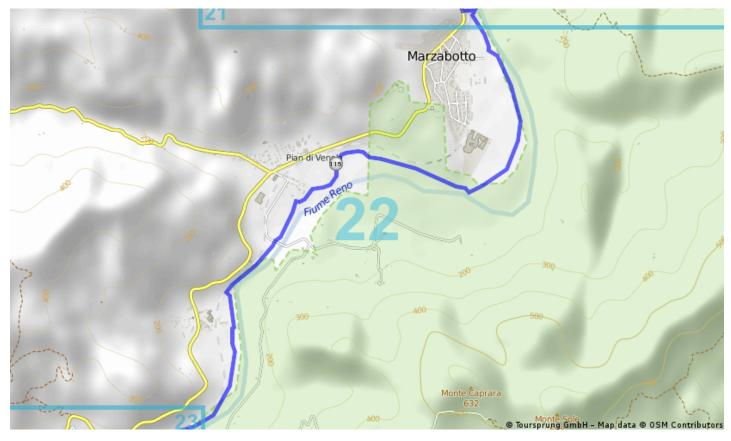
Map 19 / 30



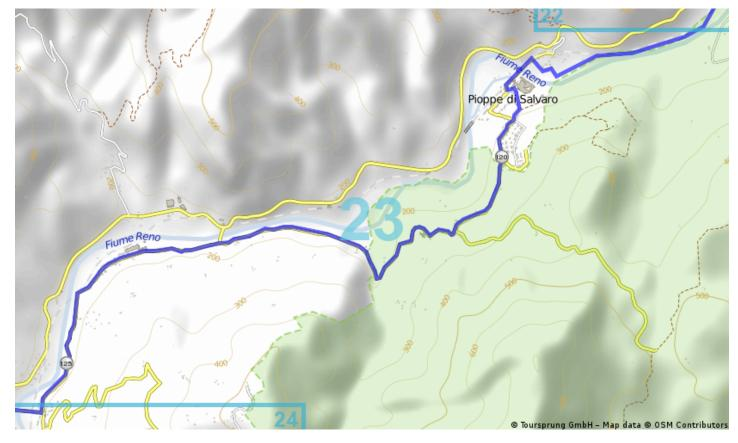
Map 20 / 30



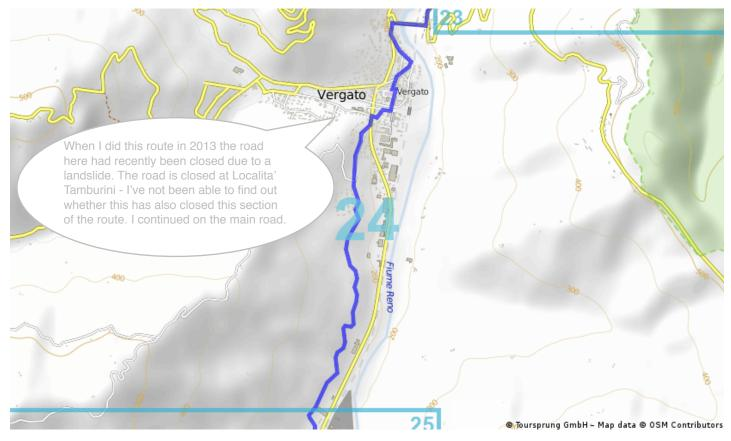
Map 21 / 30

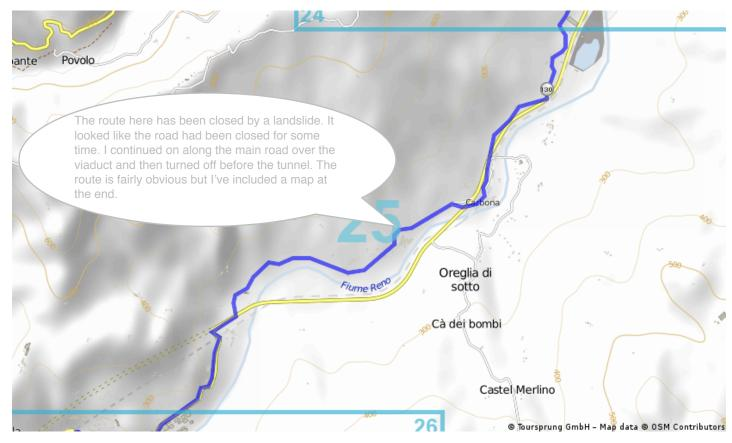


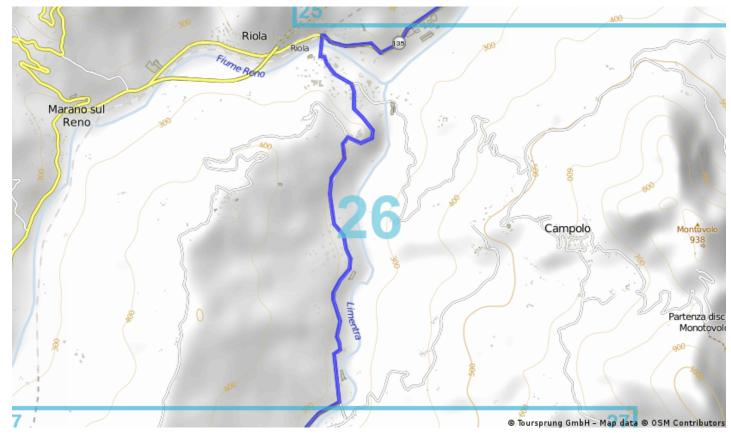
Map 22 / 30



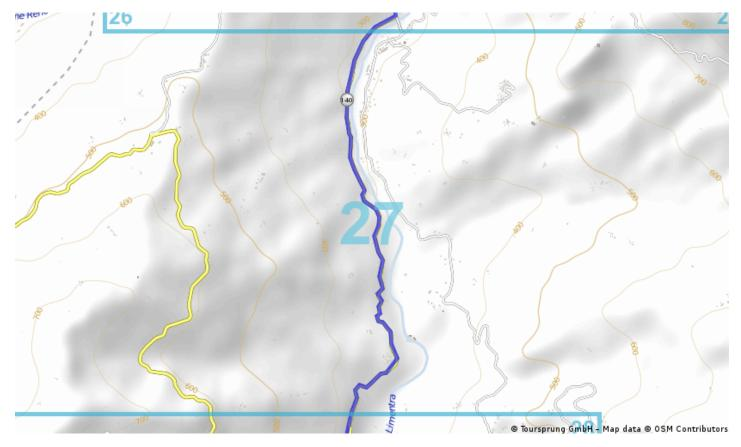
Map 23 / 30



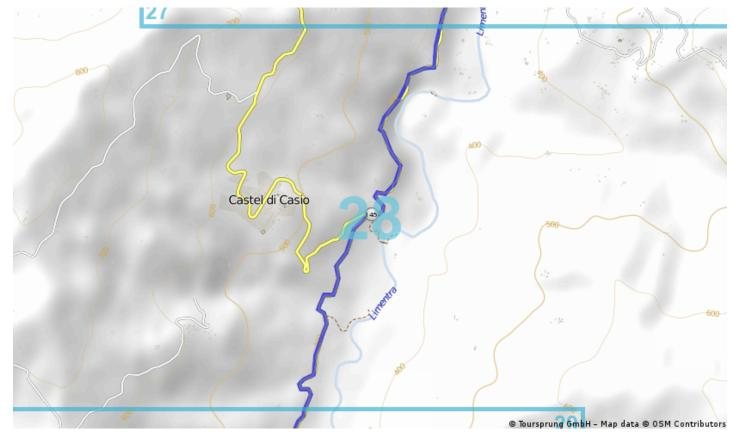




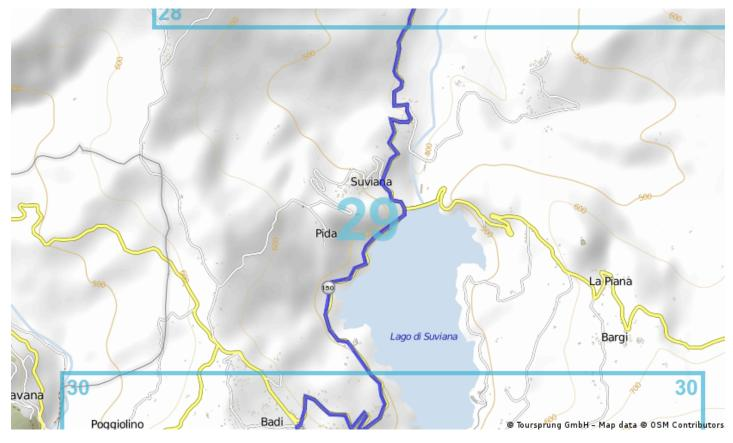
Map 26 / 30



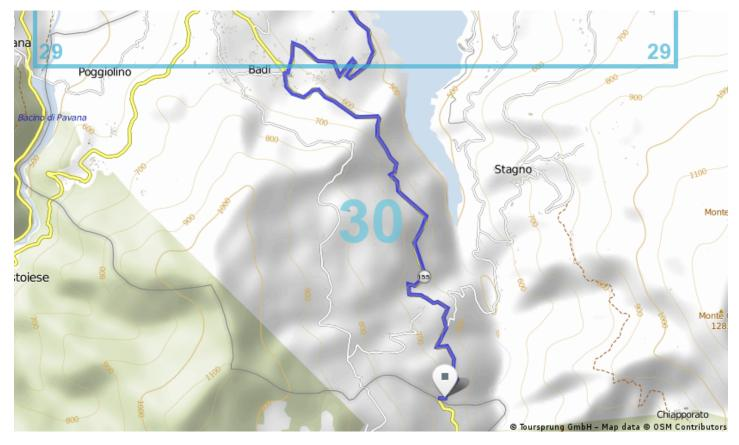
Map 27 / 30



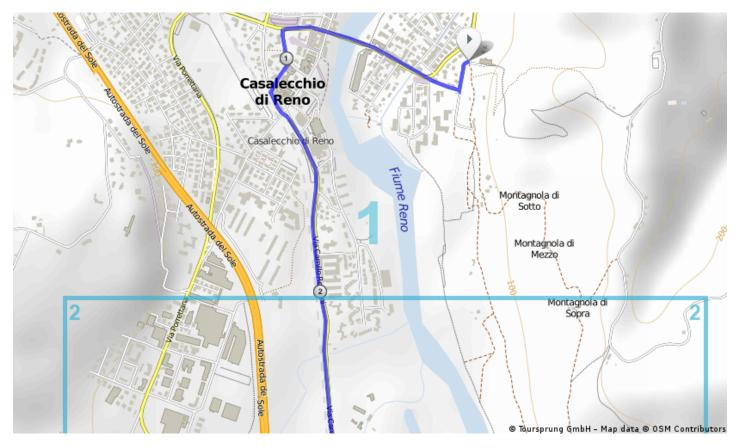
Map 28 / 30



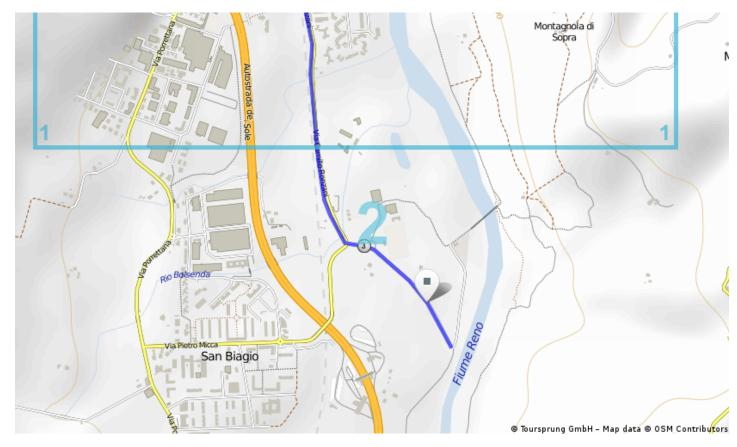
Map 29 / 30



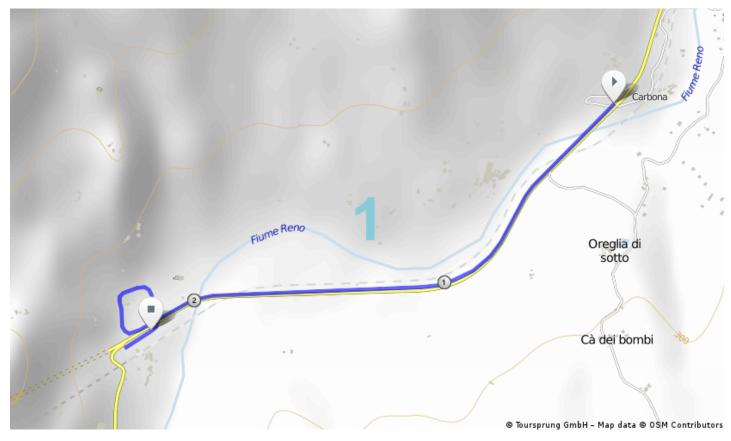
Map 30 / 30




Map 1 / 2




Map 2 / 2




Map 1 / 1



Map 1 / 2



Map 2 / 2



Map 1 / 1