



Opens route in mobile browser or app

Ciclopista del Sole (eurovelo 7 Italian section) - Part

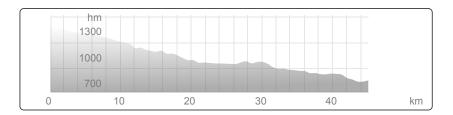
by ItalyCyclingGuide

Part of the Ciclopista del Sole (eurovelo 7) cycleway. This section is also known as the EisackTal Radweg, Ciclabile Valle del Isarco, Ciclabile del Brennero. If you are heading north to south the route is mainly downhill. For more information please go to italy-cycling-guide.info.

DISTANCE: 45 km

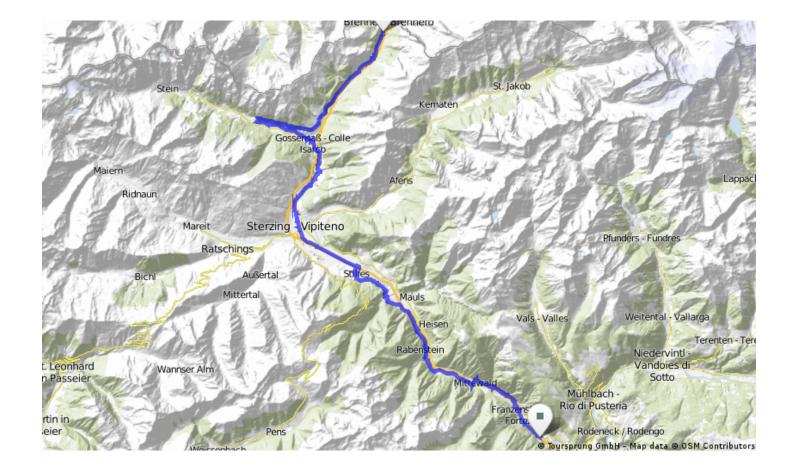
TOTAL VERTICAL CLIMB: 120 hm

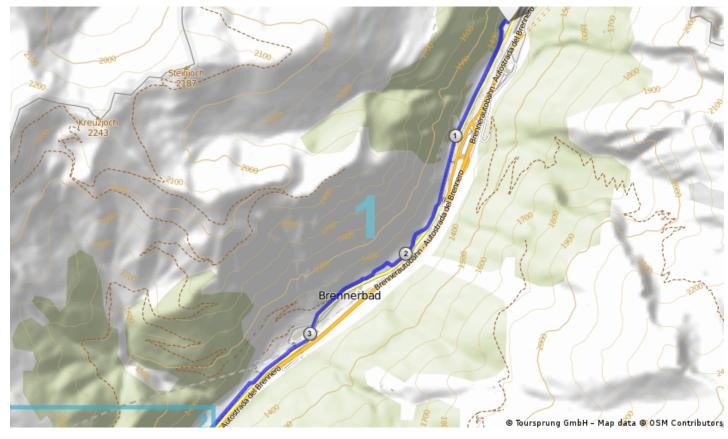
SURFACE: Paved



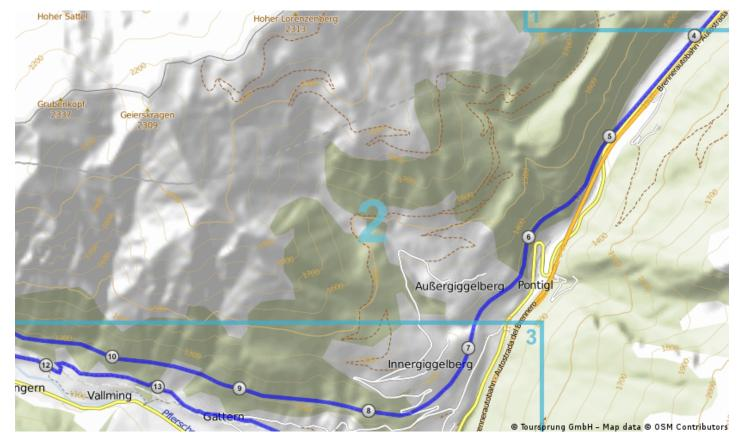




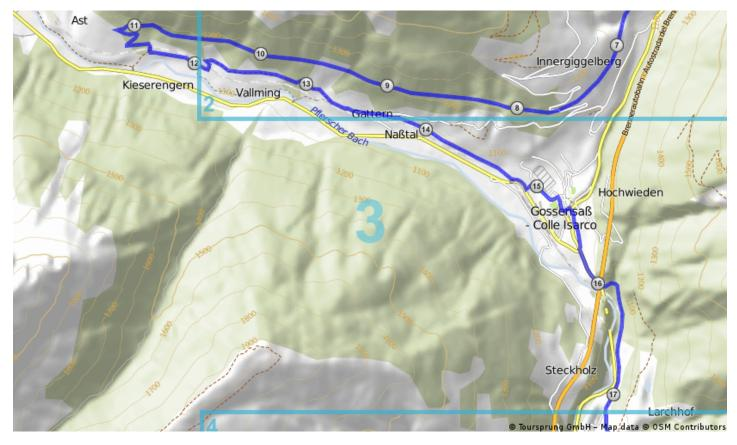




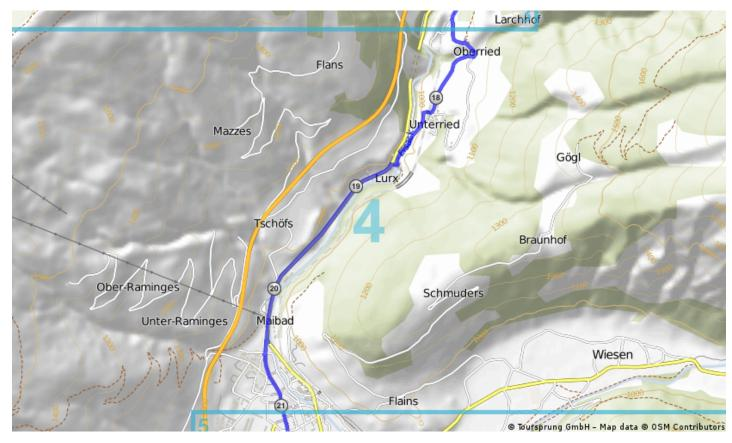
Map 1 / 9



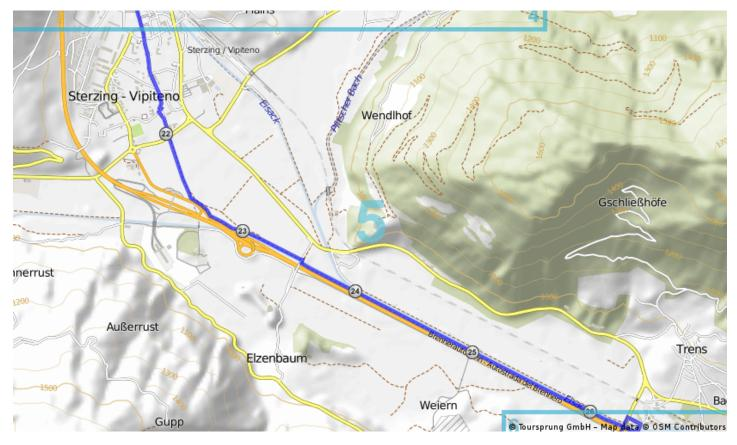
Map 2 / 9



Map 3 / 9



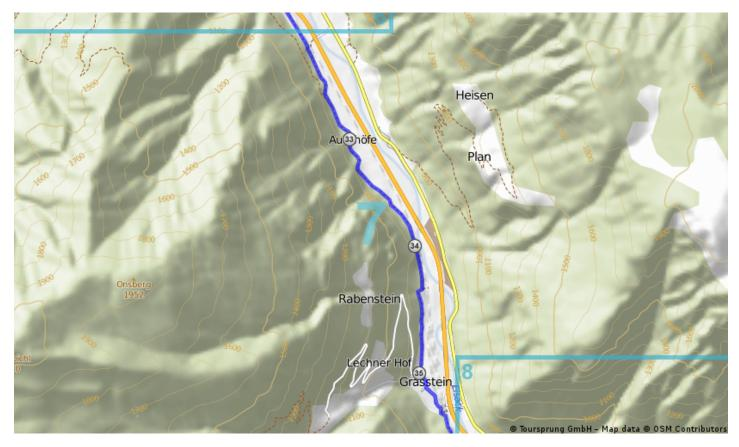
Map 4 / 9



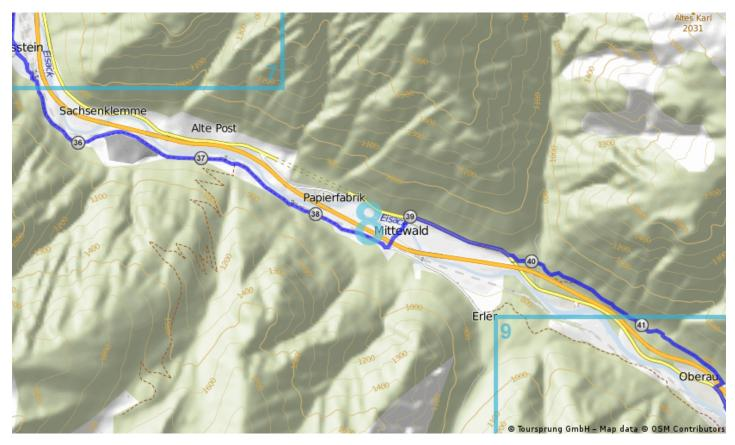
Map 5 / 9



Map 6 / 9



Map 7 / 9



Map 8 / 9



Map 9 / 9